

# Background Report

Smythesdale Structure Plan December 2024

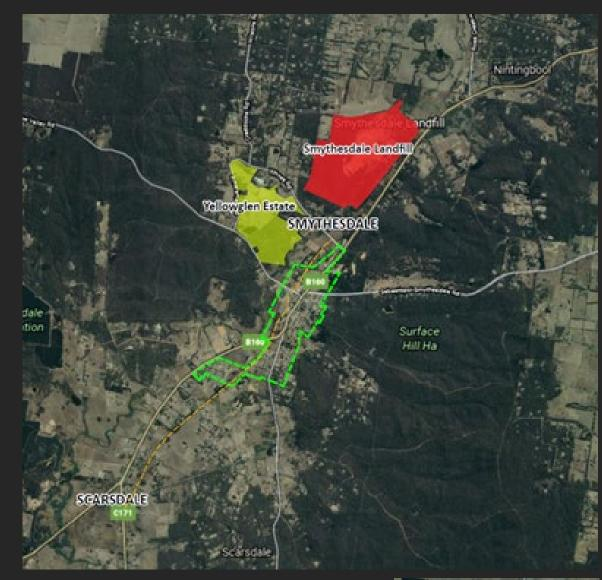


# Changes from 2010 to 2019

Currently -

## Constraints and Opportunities

- Landfill
- Bushfire risk
- Equestrian Centre
- Sewer district
- Rail Trail
- Cultural heritage and character
- Bushland surrounds
- Proximity to Ballarat





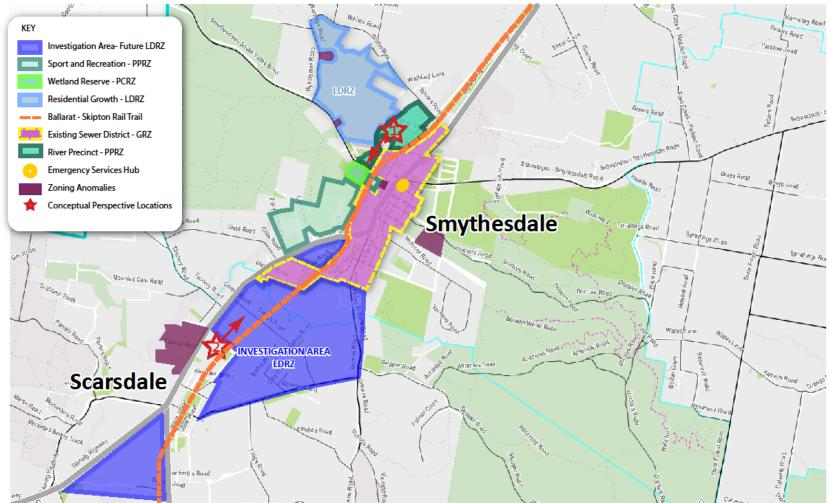
## Future Directions include:

Investigate areas for Future Low Density Residential Zone

Rezone Sewer district to General Residential Zone

Prepare a Masterplan for the Woady Yaloak Creek Precinct to integrate recreation and open space activities along the linear reserve.

#### SMYTHESDALE SCENARIO PLANNING

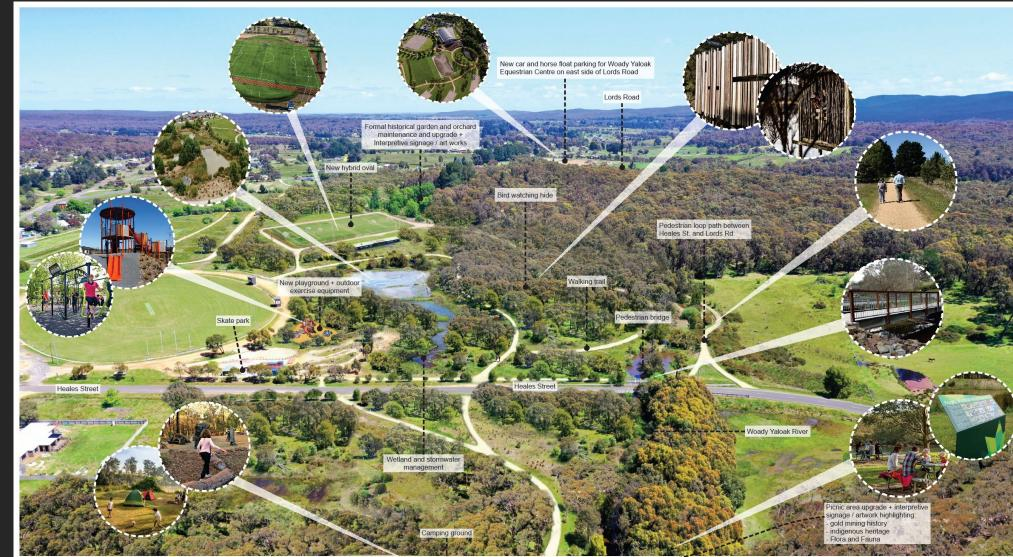






Concepts and ideas for the Woady Yaloak Reserve Masterplan

Perspective 1



4--

### Woady Yaloak Reserve, Smythesdale

Conceptual Perspective Prepared by Thomson Hay Landscape Architects Date: 19 November 2021



Concepts/ ideas for residential growth south of Smythesdale and north of the Cemetery

### Perspective 2



Low Density Residential Zone Infill - Careys Road Precinct, Smythesdale

**Conceptual Perspective** 

Prepared by Thomson Hay Landscape Architects Date: 19 November 2021

